We the People of Detroit Community Research Collective

Links:

wethepeopleofdetroit.com/communityresearch Facebook: We the People of Detroit Detroit Minds Dying: detroitmindsdying.org

We the People of Detroit Emily Kutil Andrew Herscher

wethepeopleofdetroit@gmail.com emily.kutil@gmail.com herscher@umich.edu





We the People of Detroit Founders (left to right):

Debra Taylor, Cecily McClellan, Chris Griffith, Aurora Harris, Monica Lewis-Patrick

Aurora Harris	Co-Founder/Secretary of We the People of Detroit
Monica Lewis-Patrick	Co-Founder, President and CEO of We the People of Detroit
Debra Taylor	Co-Founder/Director of Finance and Development of We the People of Detroit
Julia Cuneo	Youth Organizer, We the People of Detroit
Nadia Gaber	MSTP MD/Ph.D. Student, University of California Berkley
Andrew Herscher, Ph.D.	Associate Professor of Architecture, University of Michigan
Gloria House, Ph.D.	Professor Emeritus, University of Michigan Dearborn and Wayne State University
Emily Kutil	Instructor, University of Detroit Mercy School of Architecture
Kate Levy	Artist and Filmmaker, detroitmindsdying.org
Thomas Pedroni, Ph.D.	Associate Professor of Curriculum Studies and Policy Sociology, Wayne State University,
	Director of Detroit Data and Democracy Project
Kaitlin Popielarz	Ph.D. Student, K-12 Curriculum and Instruction, Wayne State University
Rev. Bill Wylie-Kellermann	Pastor, St. Peter's Episcopal Church, retired











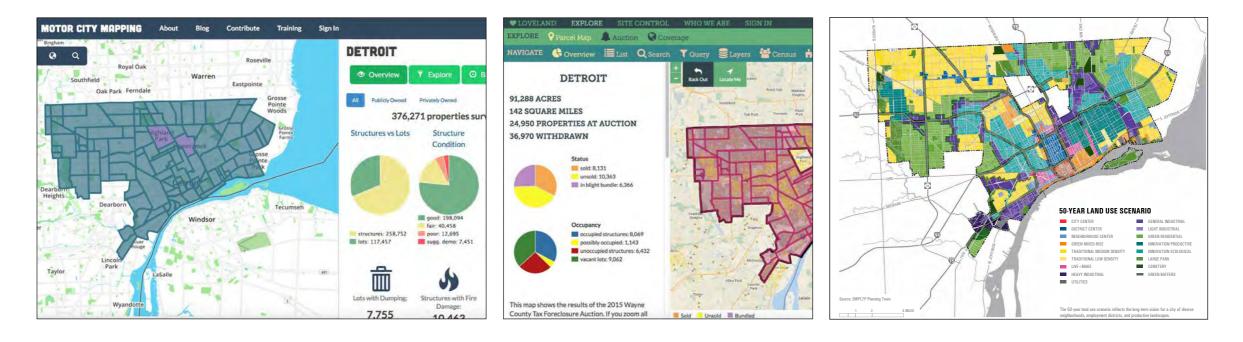
Water

Education

Land

Images: We the People of Detroit, Detroit Independent Freedom Schools Movement, Detroit People's Platform

The context of data and mapping in Detroit




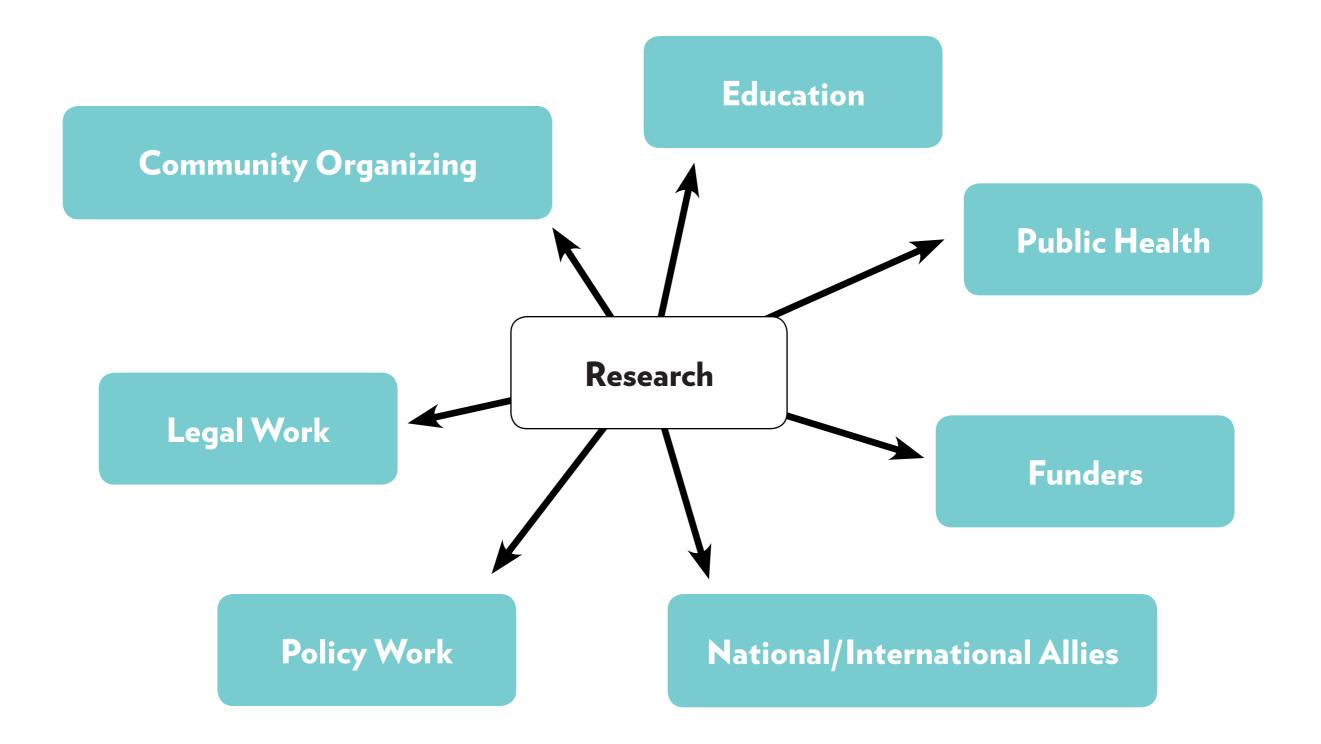
Motor City Mapping

Loveland

Detroit Future City

Our Process and Working Values





1. Make an image with existing data that answers a specific question

ex: Where is water being shut off in Detroit?

ex: Are African-American communities disproportionately taken over by Emergency Managers in Michigan? ex: How many students are being displaced by school closings in Detroit?

2. Create a new research document by compiling data to tell a story

ex: Compile regional water rate information to compare water bills in Detroit and suburban communities. ex: Compile education data to create a picture of the education landscape over time in Detroit.

3. Make a diagram that explains a complex situation clearly

ex: Explain how water bills are structured in Detroit and its suburbs. ex: Show corporate and foundation influence on Detroit Public Schools.

MAPPING THE WATER CRISIS

The Dismantling of African-American Neighborhoods in Detroit: Volume One

We the People of Detroit Community Research Collective (A Graphic Narrative Case Study)

1. Make an image with existing data that answers a specific question

Water Shutoffs Displace Families and Destabilize Neighborhoods Residential Water Shutoffs in Detroit based on compiled DWSD FOIA data, January 2015—February 2016 (by Census Block Group)*

0-5

5-15

15-27

27-51

51-88

City of Flint

Emergency Manager 2/2002—6/2004, 12/2011—4/2015

City of Pontiac

Emergency Manager 8/2010-8/2013

Pontiac City School District

Consent Agreement 8/2013—Present

Royal Oak Township

Consent Agreement 4/2014—Present

City of Highland Park

Emergency Manager 12/2000—7/2009 Currently under evaluation

Highland Park School District

Emergency Manager 1/2012—Present

City of Hamtramck

Consent Agreement 4/2012—8/2012 Emergency Manager 3/2013—12/2014

City of Detroit

Consent Agreement 4/2012—8/2012 Emergency Manager 3/2013—12/2014

Detroit Public Schools

Emergency Manager 3/2009—Present

Wayne County

Consent Agreement 8/2015-Present

City of Inkster

Consent Agreement 2/2012-Present

City of Allen Park

Emergency Manager 10/2012-9/2014

City of Lincoln Park

Emergency Manager 7/2014—12/2015

City of River Rouge

Consent Agreement 12/2009—Present

City of Ecorse

Emergency Manager 10/2009-4/2013

Race and Municipal Emergency Management in Southeast Michigan

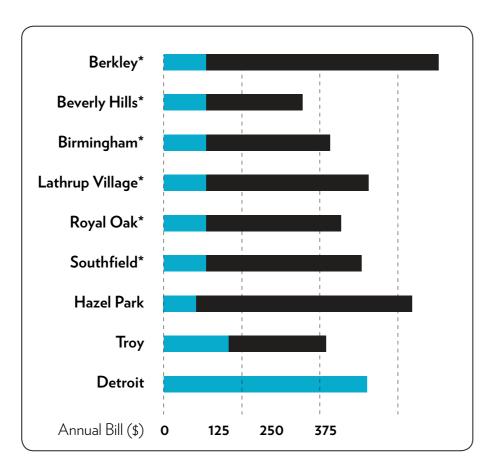
1. Make an image with existing data that answers a specific question

Muskegon Heights School District Emergency Manager 4/2012–Present City of Benton Harbor Emergency Manager 4/2010–3/2014 Benton Harbor Area Schools Consent Agreement 9/2014–Present

- 25 African-American People
- 25 White People
- 25 People of Other Races

Municipalities under past or current Emergency Management

or Consent Agreement



2. Create a new research document by compiling data to tell a story

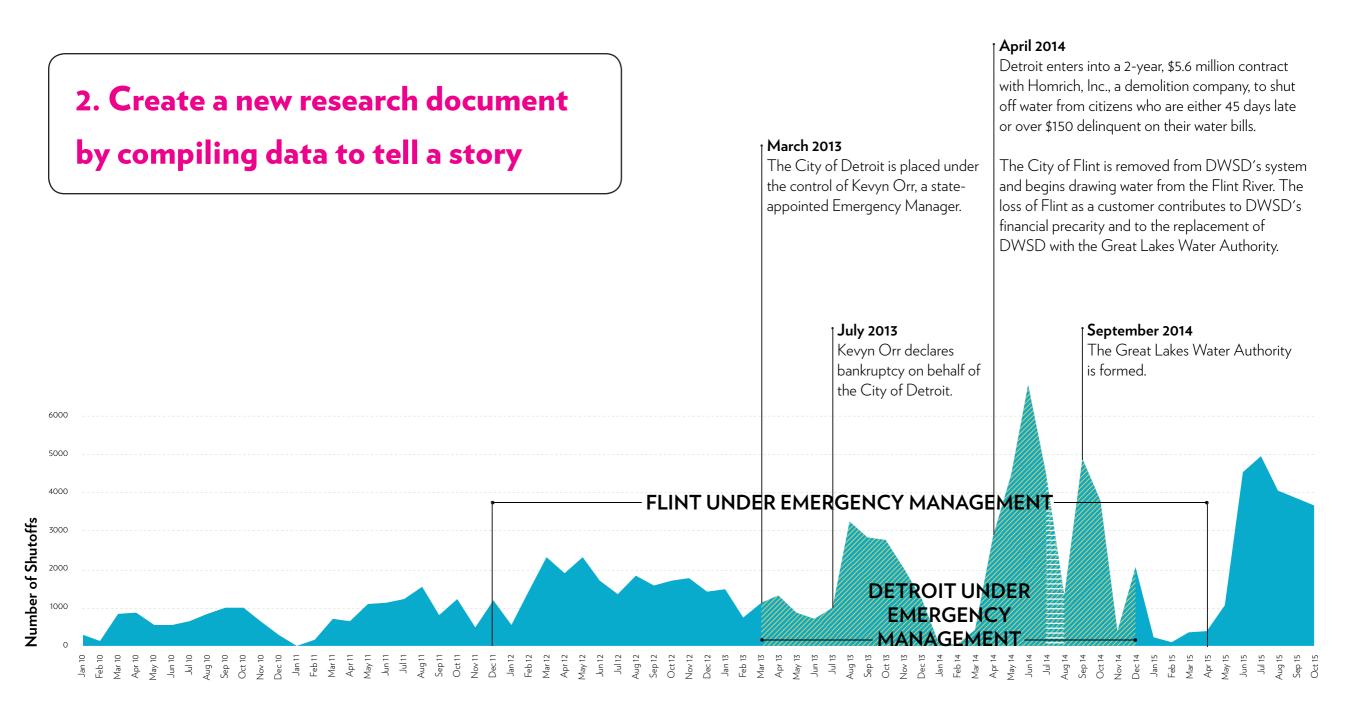
Wholesale Rates vs. Retail Markups

Annual water service bill of a residential customer using 8,400 cubic-feet of water per year with a standard 5/8" meter. Does not include wastewater. *Member of South Oakland County Water Authority

Money retained by DWSD

Money retained by suburban municipality

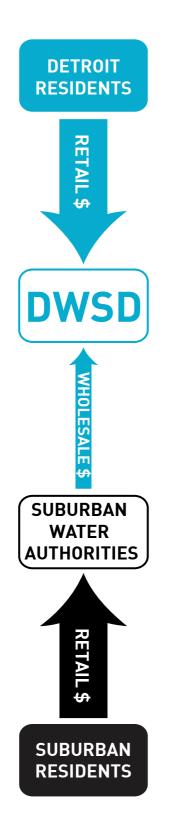
DWSD Wholesale Suburban Water Rates



Water Shutoffs, Emergency Managment, the Removal of Flint from DWSD System, and the Great Lakes Water Authority

Data Sources

Water Shutoffs: Detroit Water and Sewerage Department. Community Resistance Timeline: Bill Wylie Kellermann, "Water Struggle Timeline," On the Edge, Autumn/Winter 2015.



3. Make a diagram that explains a complex situation clearly

DWSD Wholesale Suburban Water Rates

Data Collection, Storage and Compilation

- Excel spreadsheets
- Numbers (mac version of Excel)
- Google Drive

Mapping

- QGIS (Open-source GIS software available at qgis.org)

Graphics

- Adobe Illustrator

1. Your Own Community

"Big data" can be useful, but often the information you need is already within your community. Consulting experts within your network and doing community surveys are some of the most powerful ways to visualize information that will be useful to your community.

2. Open Data Portals

Most city, state and national governments have open data portals where they share data, geographic and otherwise.

3. Census Data

Download census data at nhgis.org (NHGIS = National Historical Geographic Information System)

4. Freedom of Information Act (FOIA) Requests

Public bodies (city, state, and national government organizations) must honor FOIA requests. If the data you need is held by one of these organizations, you can submit a FOIA request.